### OCALA, FL



#### SIZE

79,590 square feet

#### DEMOGRAPHICS

l mile	3 mile	5 mile				
Population 3,027	on 19,897	65,233				
Househo	9 <b>lds</b> 8,721	28,789				
<b>Median HH Income (\$)</b> 60,691 57,829 52,477						

#### MAJOR TENANT(S)

Publix Subway

#### LEASING CONTACT

**Jamie Pearson** Mobile (770) 355-0954 jpearson@phillipsedison.com



# Heath Brook Commons SW 66th St



#### LOCATION

5400 SW College Road | Ocala, FL 34474

#### PROPERTY HIGHLIGHTS

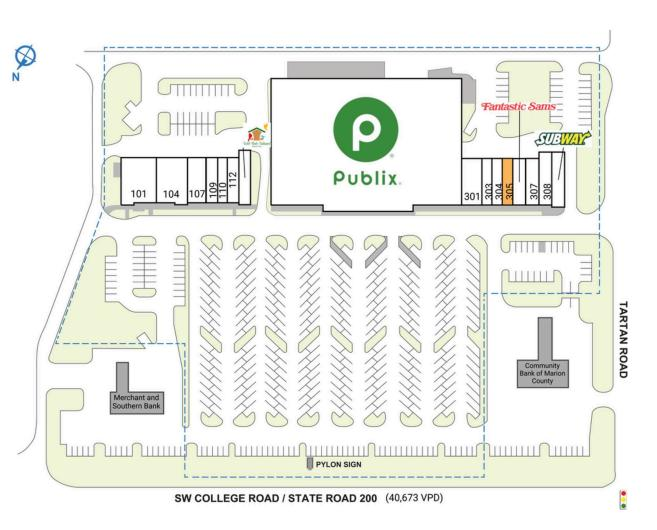
- Anchored by Publix, the leading grocer by market share in the Ocala area
- Additional tenants include Subway and Fantastic Sams
- Located in Ocala, Florida with a population greater than 22,300 in a three-mile radius
- The center is located on College Road and State Road 200 which benefits from over 40,673 vehicles per day

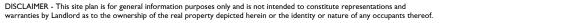


## PHILLIPS EDISON & COMPANY®


5400 SW College Road	Ocala, FL 34474
----------------------	-----------------

SPACE	TENANT	SQ. FT.			
Shad I	Community Bank of Marion County				
Shad2	Merchant and Southern Bank				
Shad3	Highland Apartment				
101	Family Diner	3,500 SF			
104	Milano	3,500 SF			
107	Pro Nails	2,100 SF			
109	Farmers Insurance	1,200 SF			
110	Natural Life	1,100 SF			
112	Scenthound	1,300 SF			
113	Wild Birds Unlimited	1,300 SF			
200	Publix	54,340 SF			
301	Liquors of Ocala	2,100 SF			
303	One Hour Cleaners	1,050 SF			
304	New China Restaurant	1,050 SF			
305	AVAILABLE	1,050 SF			
306	Fantastic Sams	1,400 SF			
307	TruEar	1,400 SF			
308	Huddys Escape	1,600 SF			
309	Subway	1,600 SF			
TOTAL	. SQ. FT.	79,590			
SITE LEGEND					
<ul> <li>Available</li> <li>Leased (not occupied)</li> <li>Site Boundary</li> <li>Occupied</li> <li>Owned by Others</li> </ul>					





#### 5400 SW College Road | Ocala, FL 34474





#### 5400 SW College Road | Ocala, FL 34474



PHILLIPS EDISON & COMPANY®

## Demographic Summary Report

1990 - 2000 Census, 2022 Estimates & 2027 Projections Calculated using TAS Retrieval Retrieval Mar 20, 2023



Heath Ocala	n Brook Commons n, FL	1.00 Mile Radius	3.00 Mile Radius	5.00 Mile Radius
Population	Q2 2022 Estimated Population	3,027	19,897	65,233
	2027 Projected Population	3,155	21,371	70,948
	2010 Census Population	2,660	16,043	51,937
	2000 Census Population	961	8,076	33,985
	1990 Census Population	785	5,077	20,165
	Historical Annual Growth 1990 to 2000	2.05%	4.75%	5.36%
	Historical Annual Growth 2000 to 2010	10.72%	7.10%	4.33%
	Estimated Annual Growth 2010 to2022	1.02%	1.70%	1.80%
	Projected Annual Growth 2022 to 2027	0.84%	1.44%	1.69%
	Median Age	44.9	46.2	52.5
	Q2 2022 Estimated Households	1,516	8,721	28,789
	2027 Projected Households	1,578	9,346	31,473
	2010 Census Households	1,338	7,107	22,742
Households	2000 Census Households	523	3,669	14,680
	1990 Census Households	347	2,195	8,672
	Historical Annual Growth 1990 to 2000	4.19%	5.27%	5.41%
Hot	Historical Annual Growth 2000 to 2010	9.85%	6.84%	4.47%
	Estimated Annual Growth 2010 to 2022	0.99%	1.62%	1.87%
	Projected Annual Growth 2022 to 2027	0.80%	1.39%	1.80%
	Population per Household	1.99	2.26	2.20
_	White	59.0%	65.1%	68.4%
Population by Race	Black or African American	4.2%	8.7%	10.4%
opulatio by Race	Asian & Pacific Islander	9.5%	4.7%	3.1%
do d	Other Races	2.8%	2.2%	2.0%
-	Hispanic Population	24.5%	19.3%	16.0%
Income	Average Household Income	\$89,429	\$78,051	\$73,546
	Median Household Income	\$60,691	\$57,829	\$52,477
	Per Capita Income	\$44,869	\$34,510	\$32,885
	Flomentary	0.70/	0.00/	0.404
	Elementary	2.7%	2.3%	2.4%
s ⊋∣	Some High School High School Graduate	6.2% 25.1%	5.9% 29.8%	5.9% 31.9%
Education (Age 25+)	Some College	25.1% 18.1%	29.8% 20.6%	21.7%
duc	Associates Degree Only	9.9%	9.0%	8.7%
ЩЯ	Bachelors Degree Only	9.9 <i>%</i> 26.7%	21.2%	18.6%
	Graduate Degree	11.3%	11.2%	10.8%
Business	Number of Businesses	131	059	2 466
	Total Number of Employees	2,983	958 17,717	2,466 46.051
	Employees per Business	2,983	18.50	46,051 18.68
Bu	Residential Population per Business	22.84 23.18	20.77	26.45
	Nesidential Fopulation per Dusiness	23.10	20.77	20.45